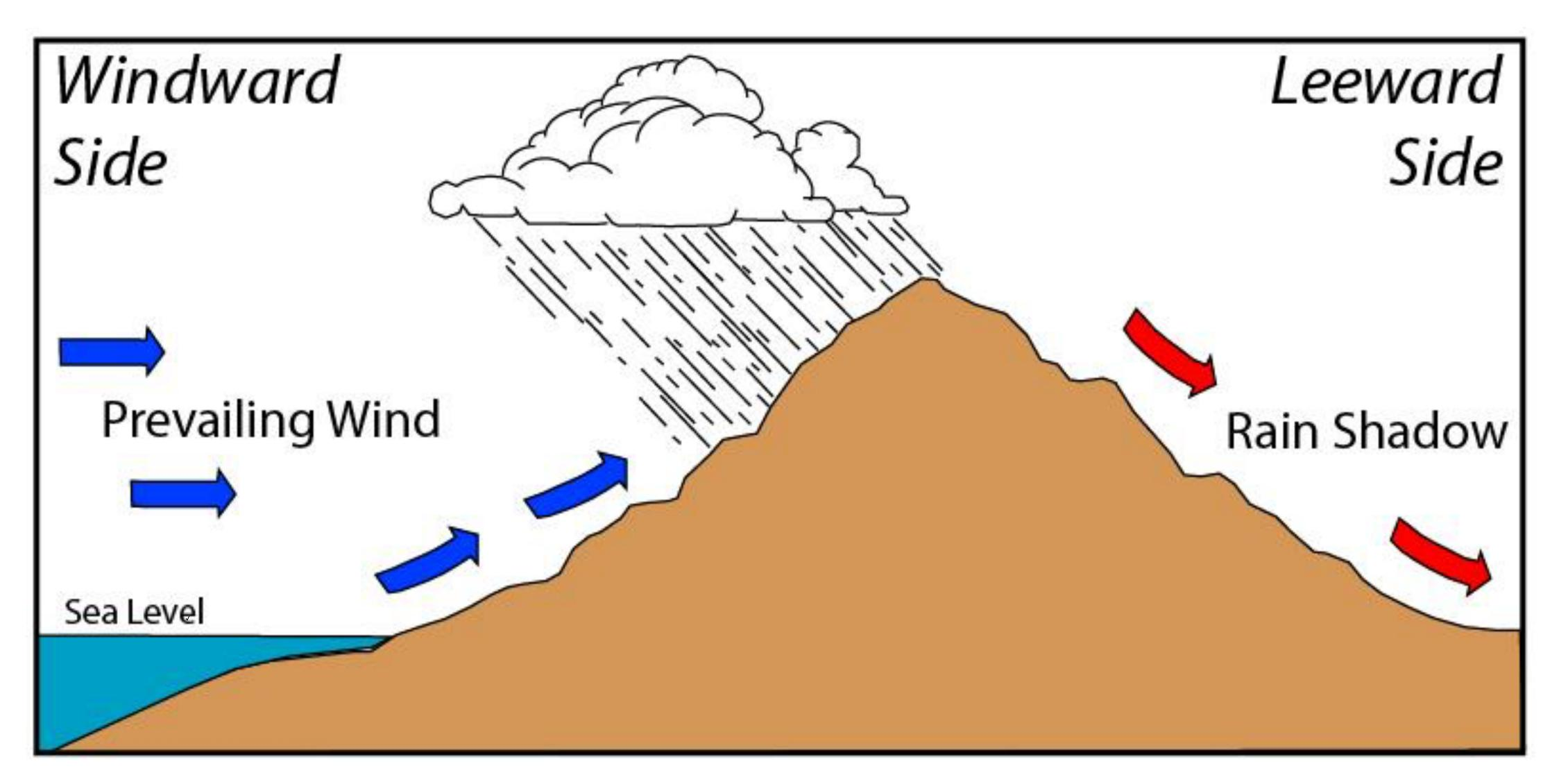
What are the features of a rain shadow?



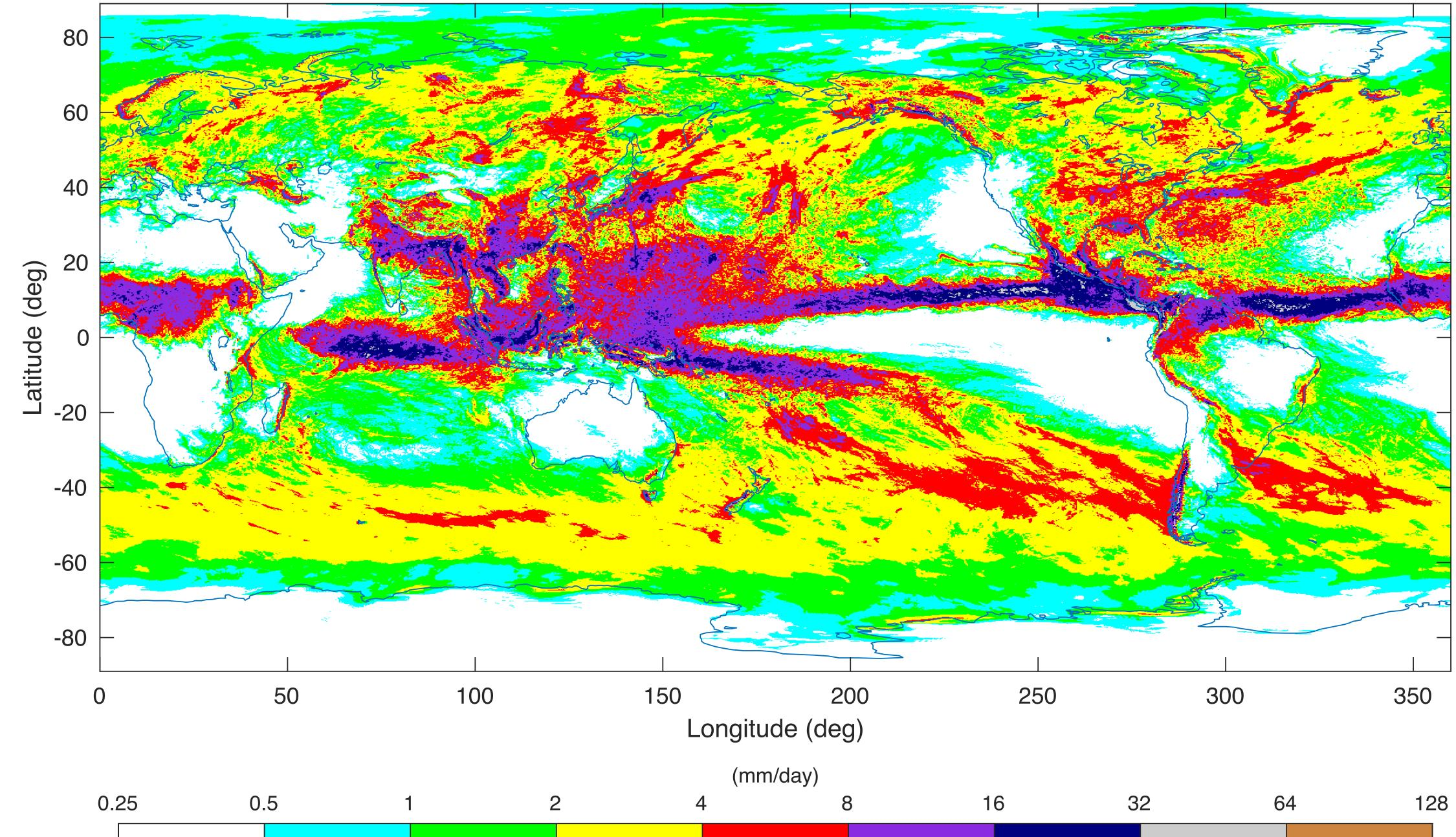
Where are some rain shadows located around the world?

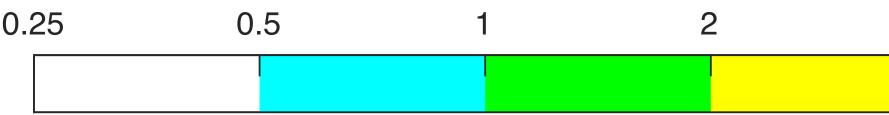
Rain Shadow What determines the intensity of a rain shadow?



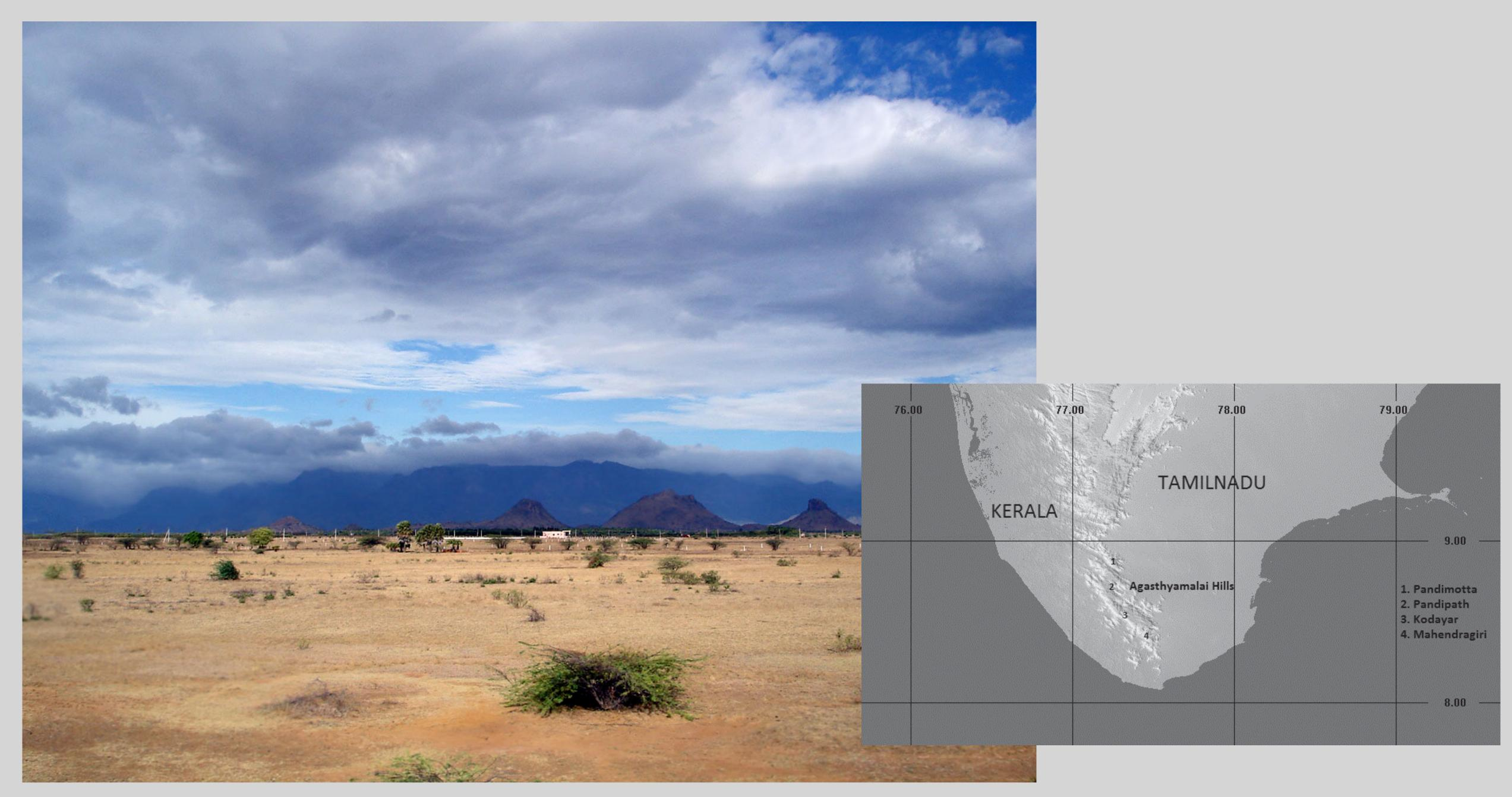


Global SAM Average Precipitation Rate (16 km, 40 days)

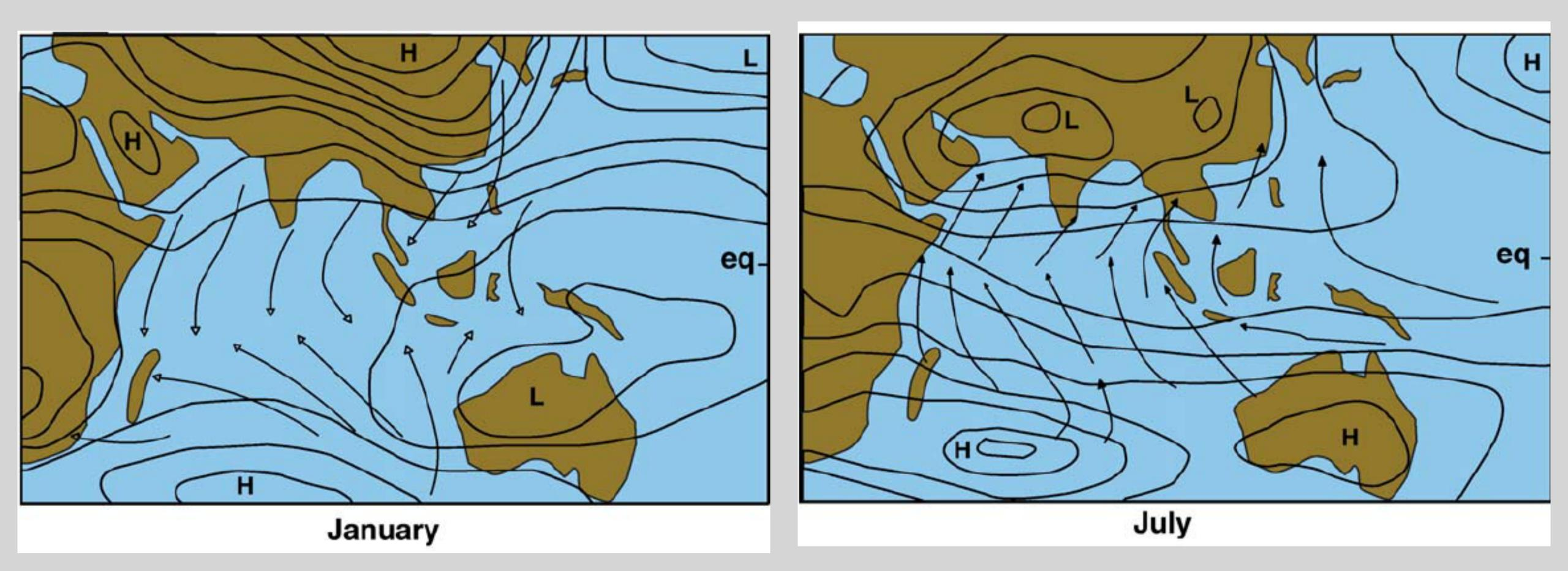


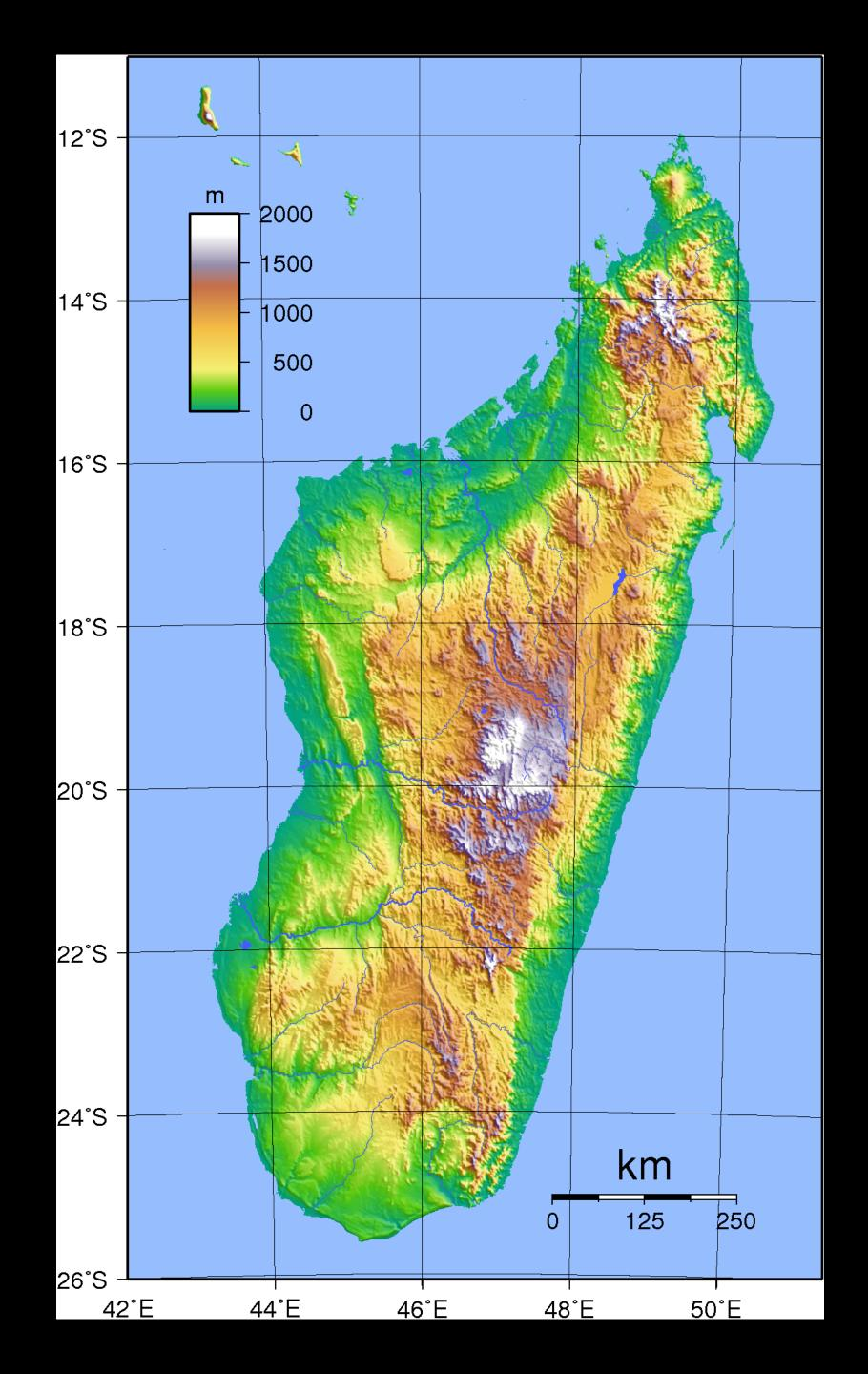


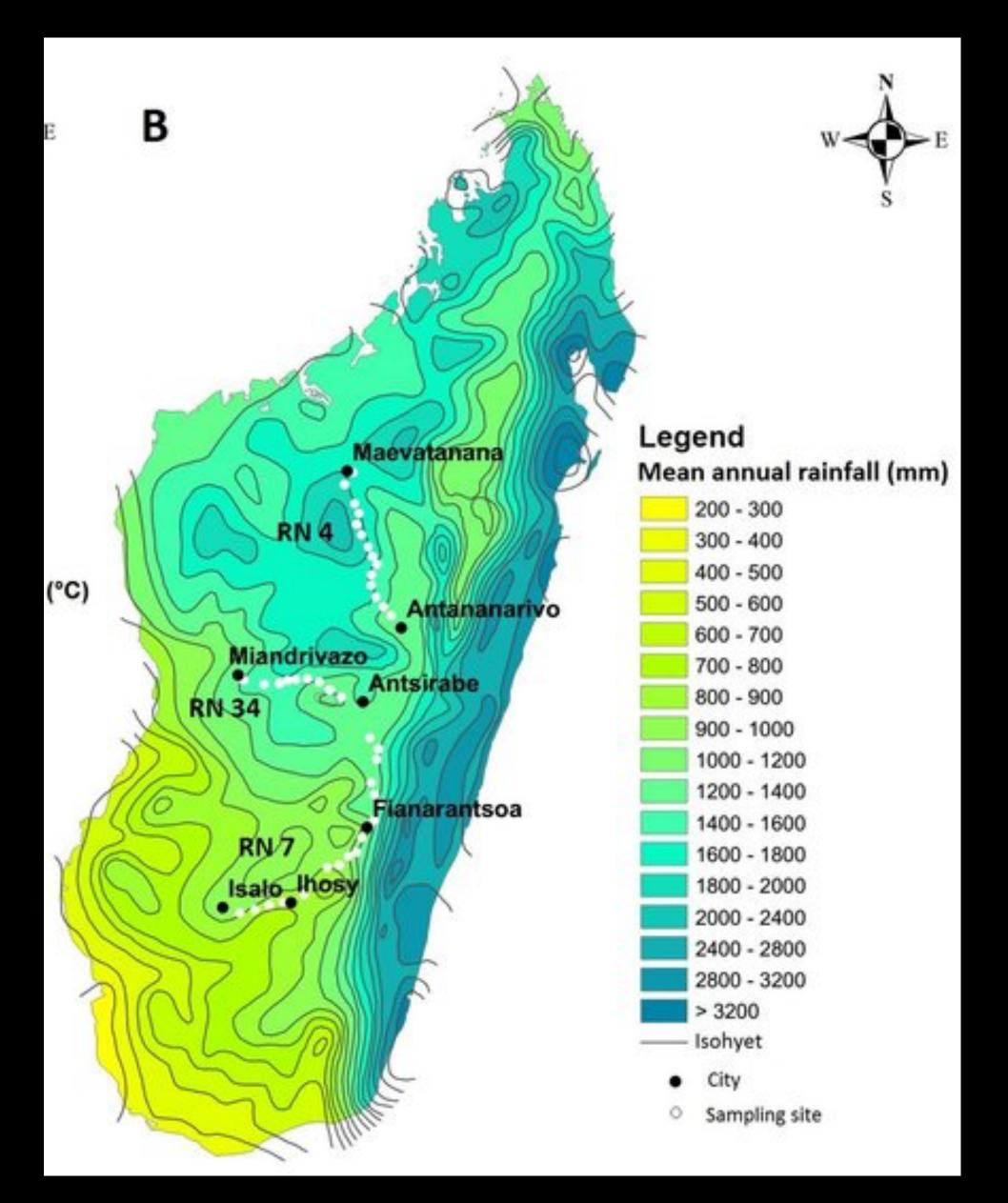
The Agasthiyamalai hills cut off Tirunelveli (India) from the monsoons



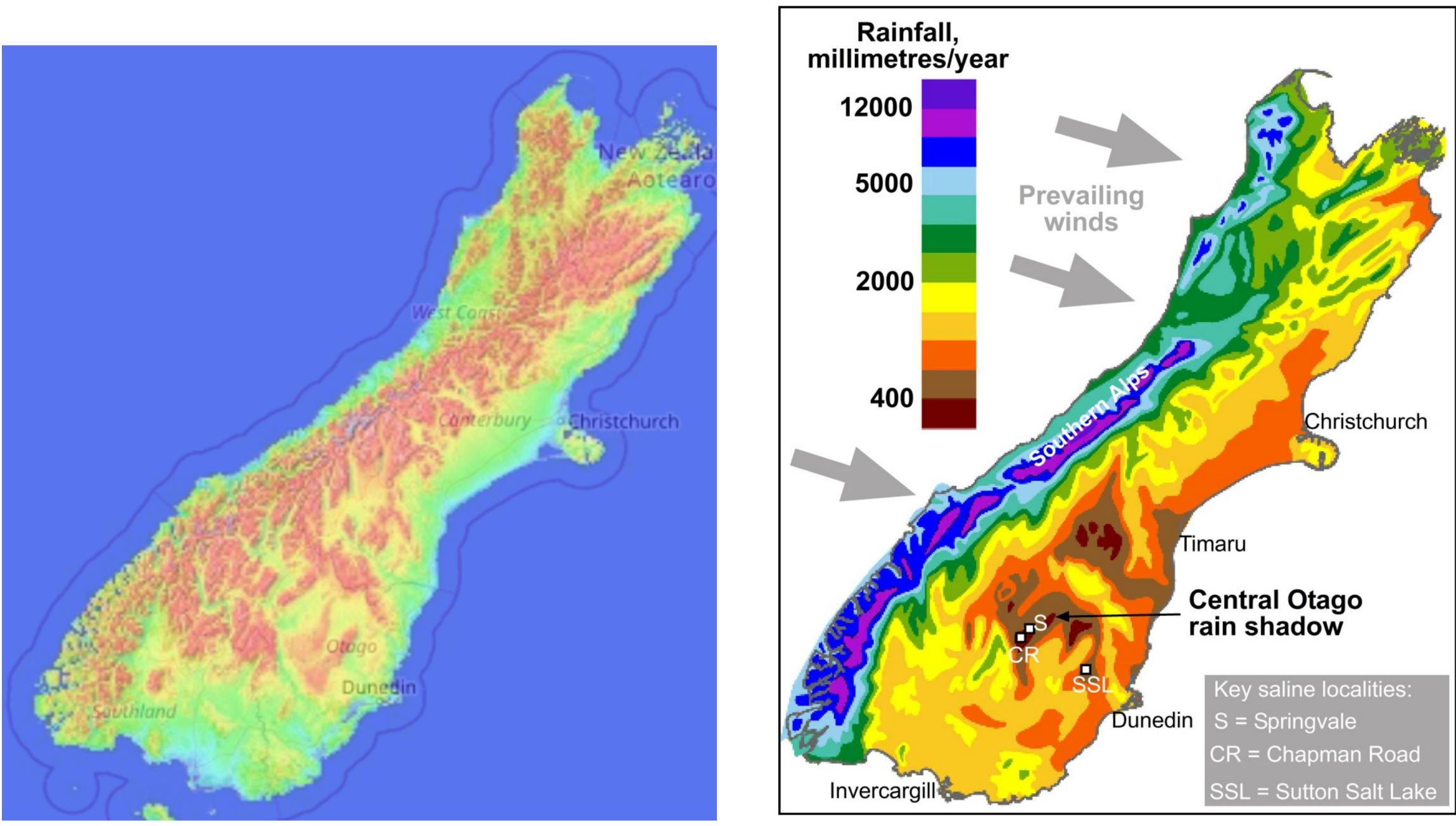
- Austral winter: (Global precip map) Madagascar Patagonia **New Zealand**
 - **Boreal winter:** Sequim



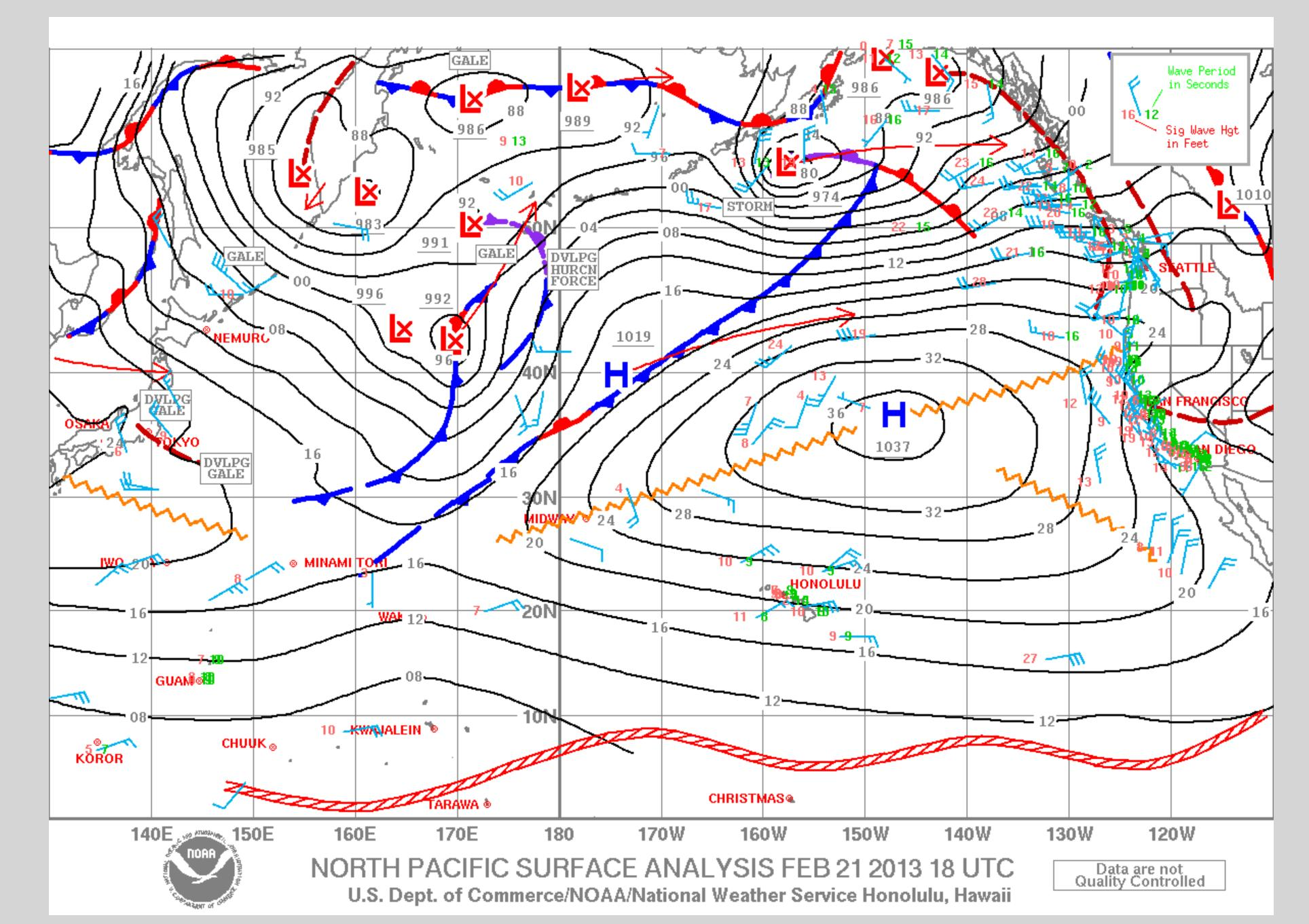




New Zealand, South Island




Hawaii and the trade winds

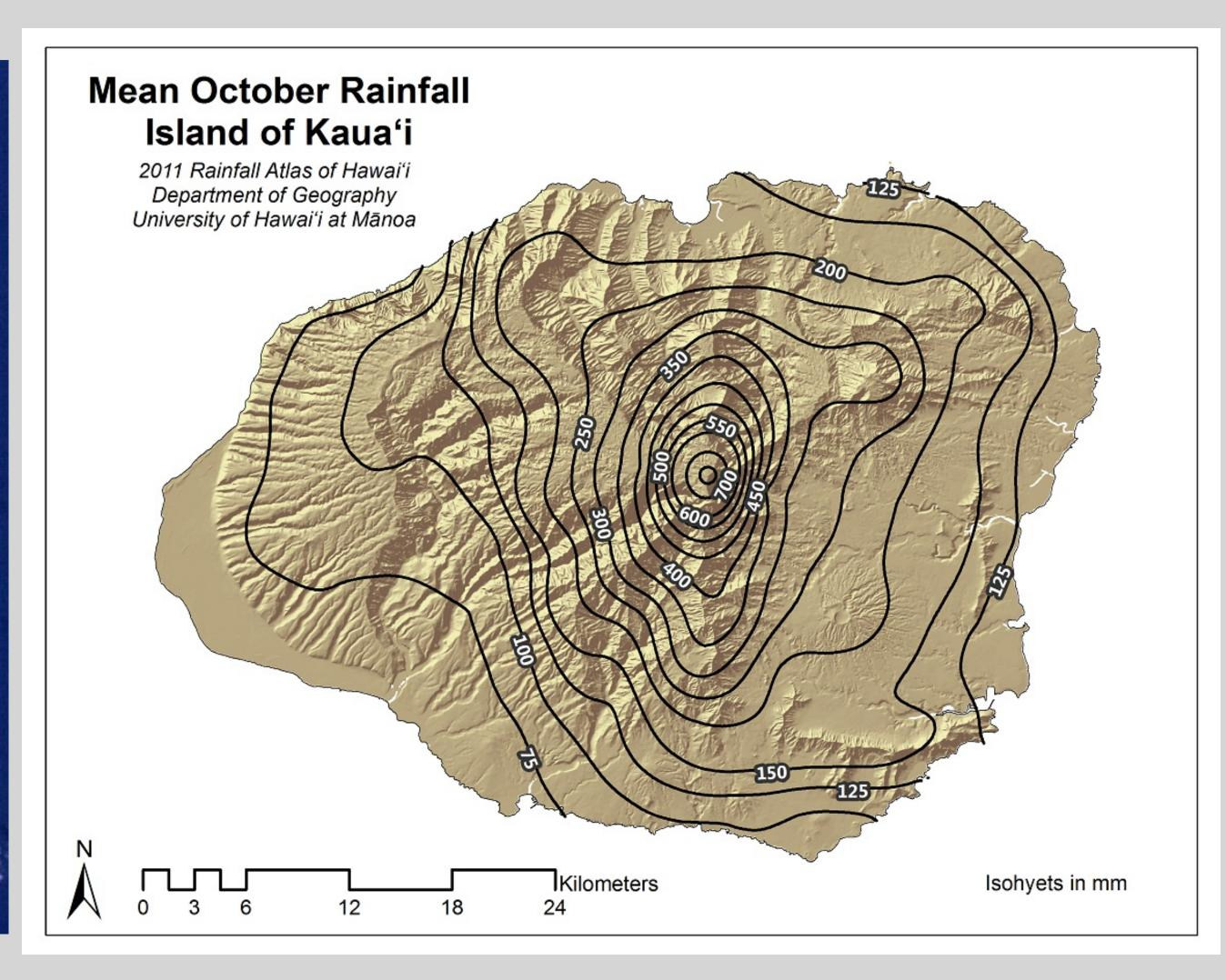


Kauai from the southwest

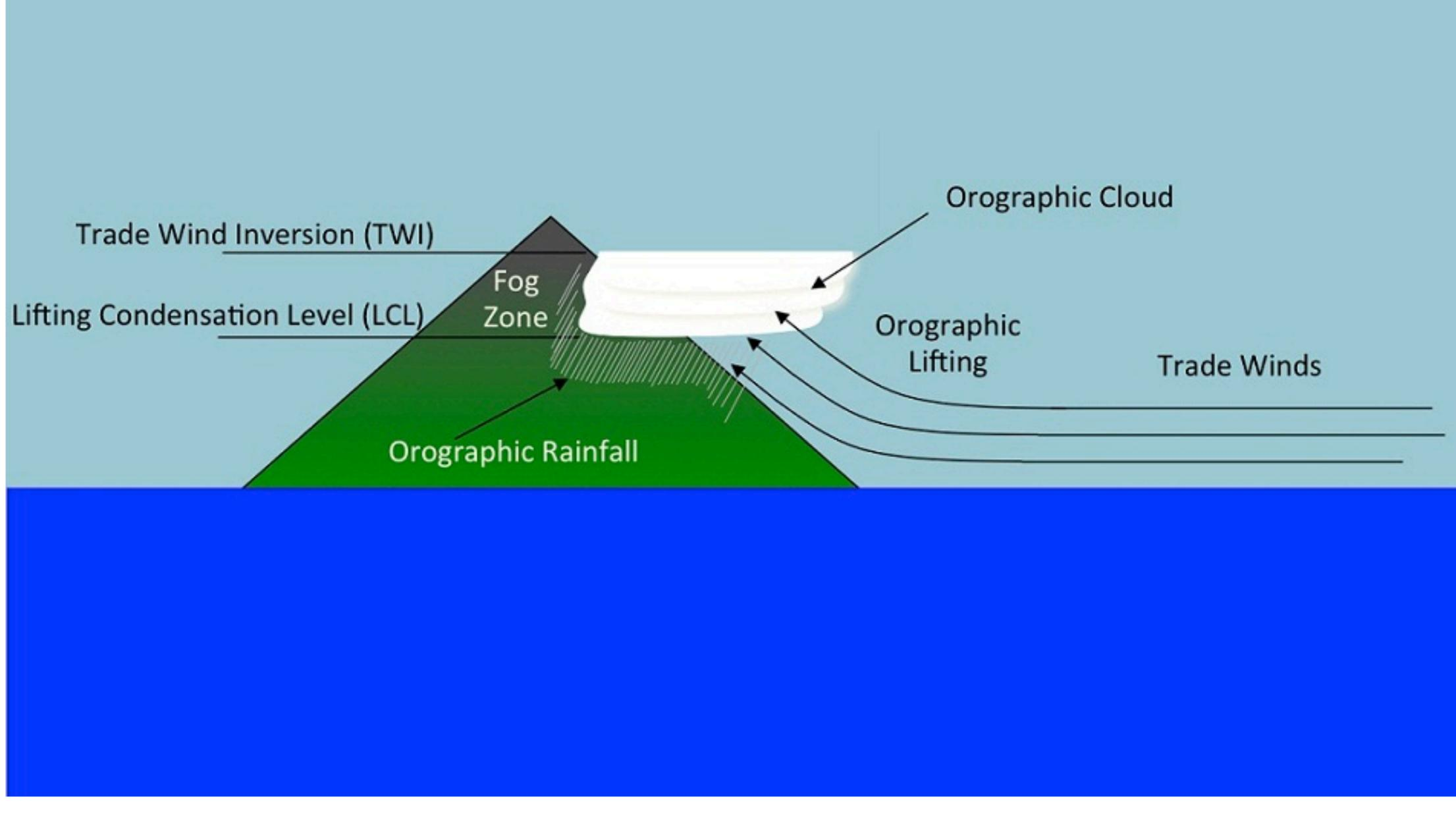




Kauai

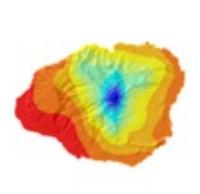


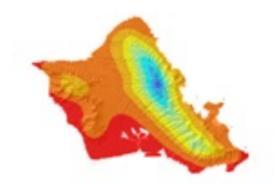
Hawai'i's Rainfall Patterns

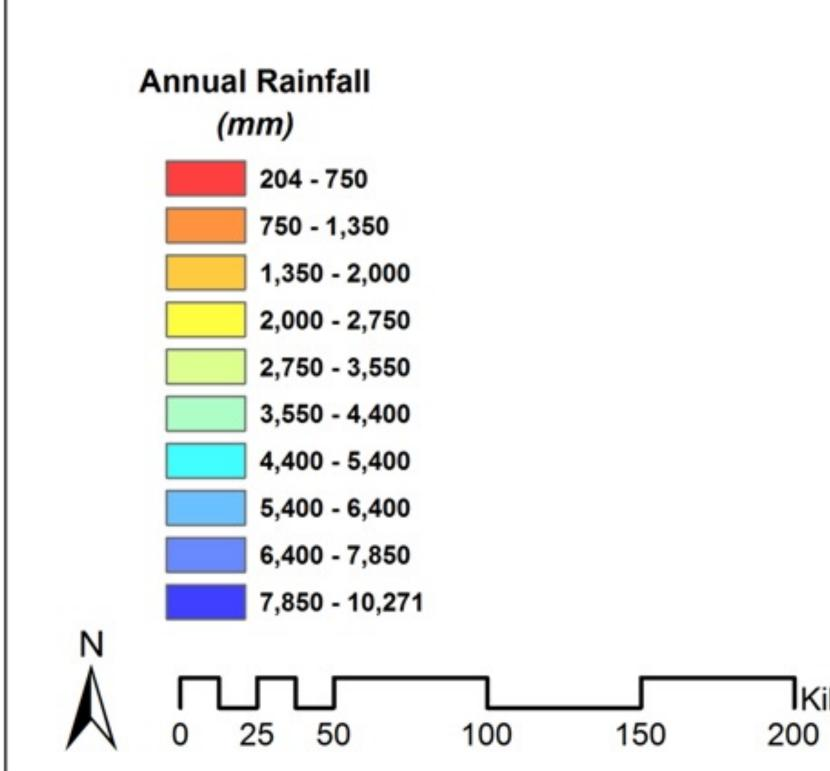


http://rainfall.geography.hawaii.edu/rainfall.html



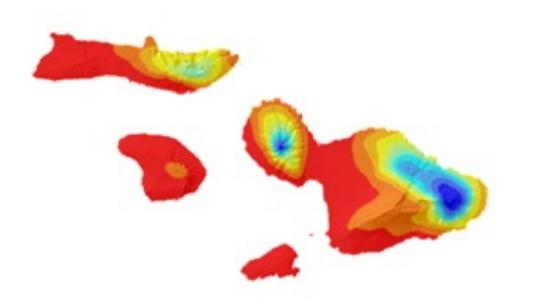


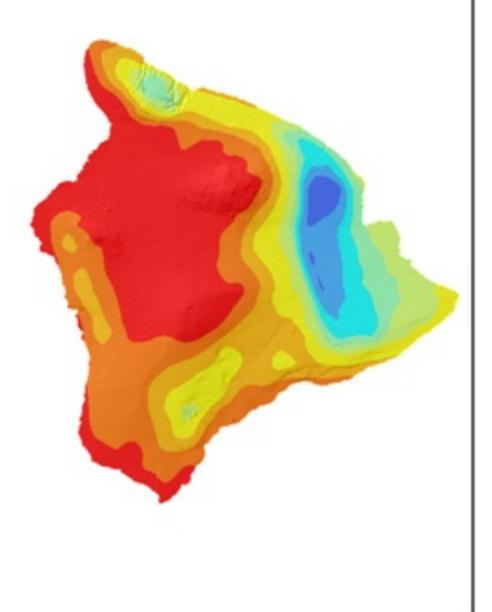




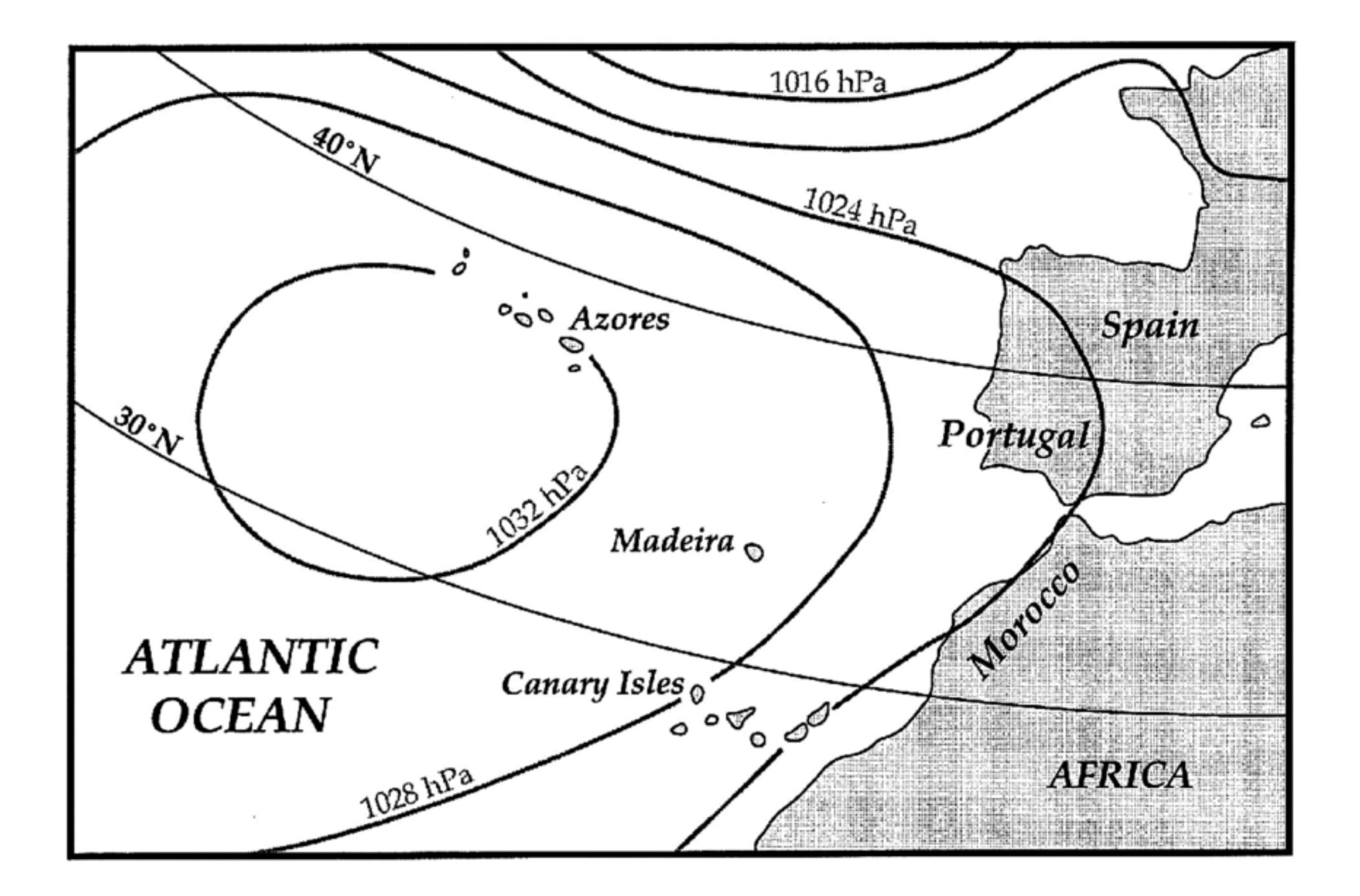
Mean Annual Rainfall State of Hawai'i

2013 Rainfall Atlas of Hawai'i Department of Geography, University of Hawai'i at Mānoa



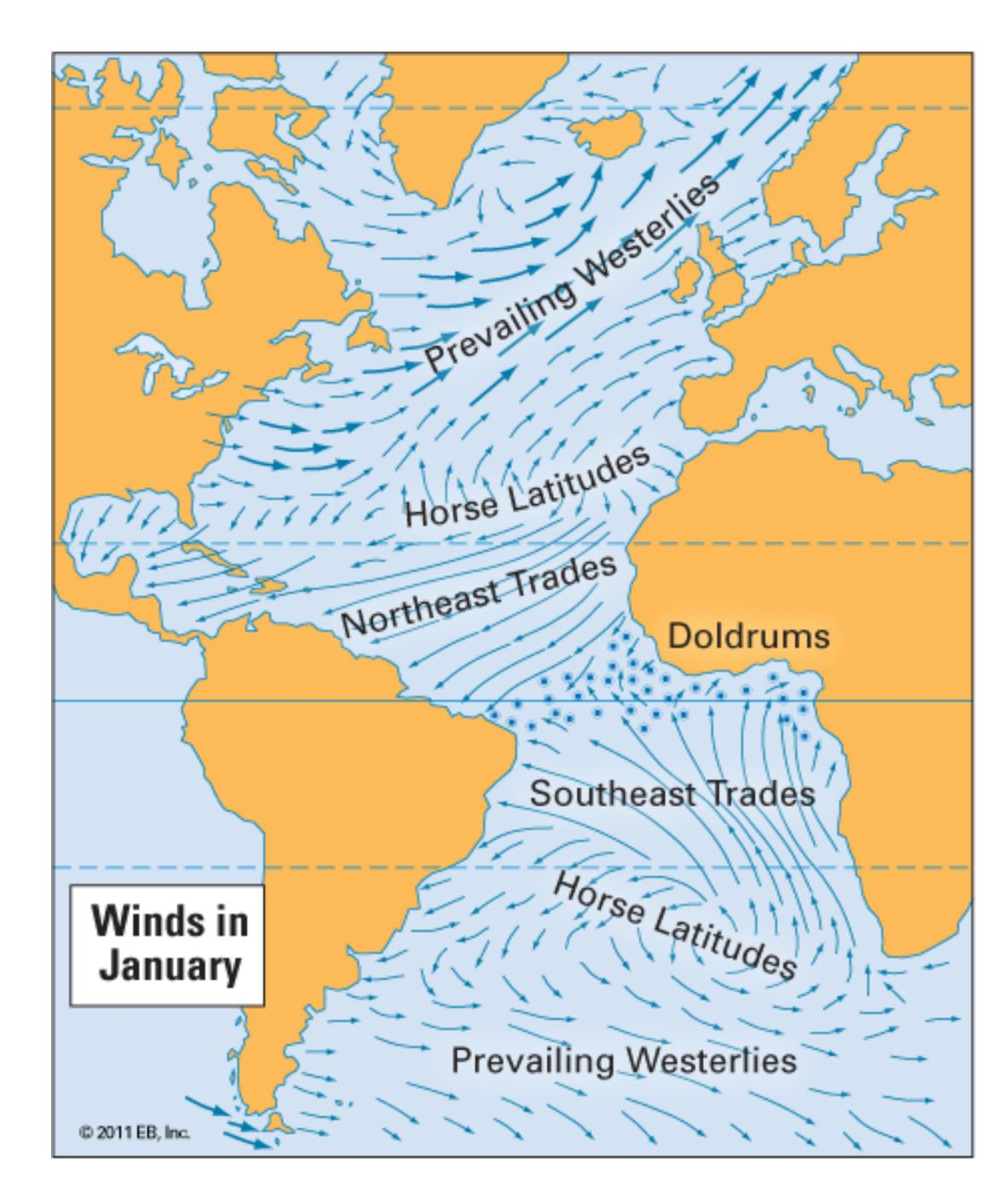


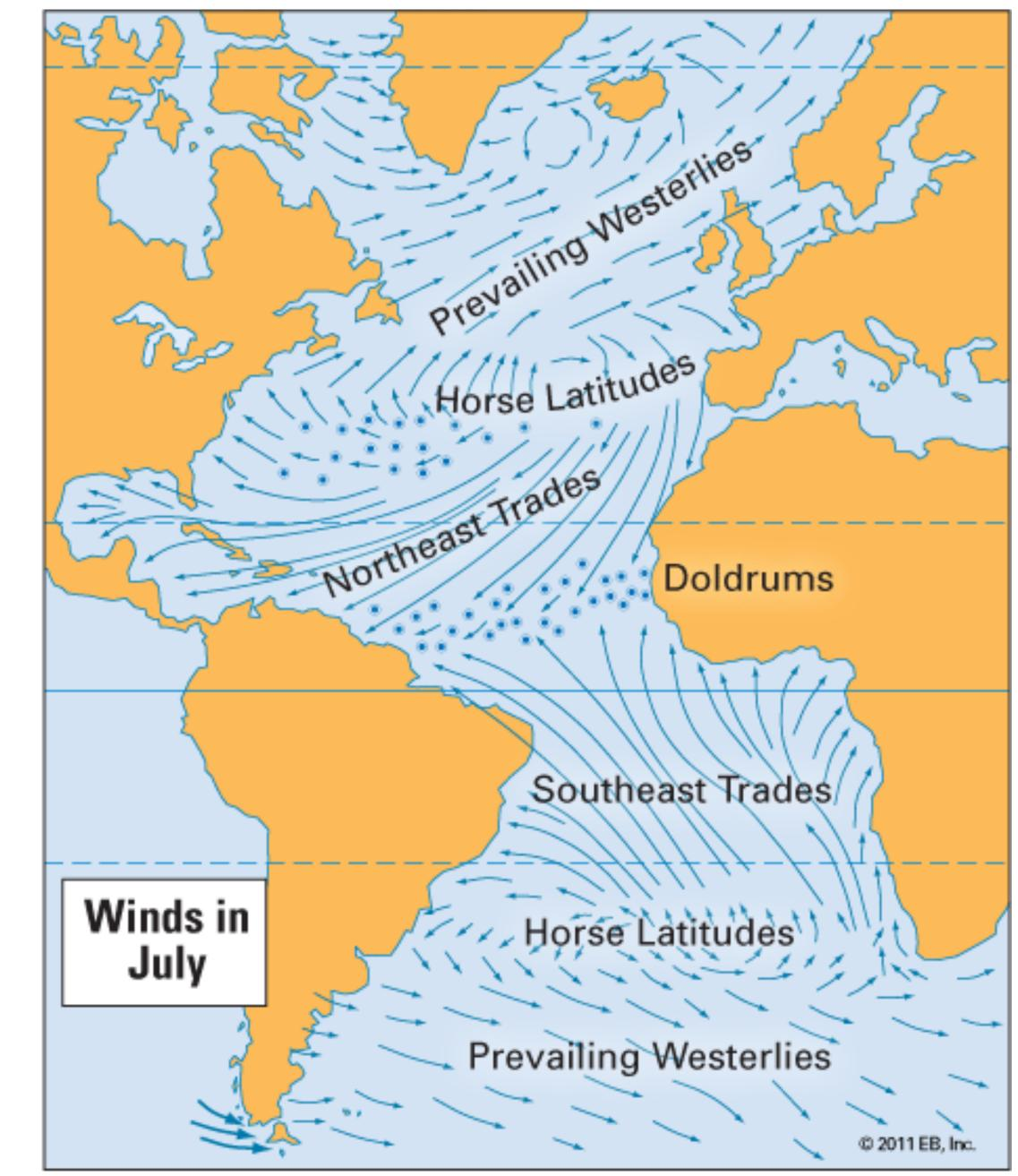
Kilometers




Tenerife, Canary Islands, has a laurisilva forest where the rain shadow effect is not present.








Fog forest



Hiker in Laurisilva forest in Anaga Rural park on Tenerife, Canary Islands, Spain



Sequim Rain Shadow

